Waveform Processing Airborne Laser Scanning System

RIEGL VQ-480 II

- high accuracy ranging based on RIEGL Waveform-LiDAR technology
- high laser pulse repetition rate up to 2 MHz
- measurement rate up to 1,250,000 measurements/sec
- perfectly linear and parallel scan lines
- compact, & lightweight design: ready for integration in UAVs with higher payload capacity
- wide field of view of 75°
- interfaces for up to 5 optional cameras
- mechanical and electrical interface for IMU/GNSS integration
- removeable storage card and integrated Solid State Disk (SSD) for data storage
- compatible with stabilized platforms and even small hatches
- seamless integration and compatibility with other RIEGL ALS systems and software packages

In further development of the *RIEGL* VQ-480 Airborne Laser Scanner Series – the *RIEGL* VQ-480 II presents itself in a completly new design that successfully takes up the already proven qualities and leads them to a new standard of performance and user-friendliness.

Its sophisticated design allows to further reduce the overall weight resulting in approx. 10 kg. Thus, the scanner is well suited for the use in manned but also in unmanned aircrafts. The VQ-480 II can seamlessly be integrated into stabilized platforms, e.g. standard gyromounts, and also into even small hatches.


Based on *RIEGL*'s proven Waveform-LiDAR technology, the scanner provides highly accurate point clouds, excellent vertical target resolution, calibrated reflectance readings, and pulse shape deviation for unsurpassed information content on each single measurement. With a measurement rate of up to 1,250,000 measurements/second and an extremely wide field of view of 75°, the VQ-480 II is the first choice for airborne surveying applications like corridor mapping, city modeling, and agriculture & forestry.

An easy to remove CFast® storage card and an integrated Solid State Disk and/or the option for streaming the scan data via LAN TCP/IP interface are provided for data transfer and storage.

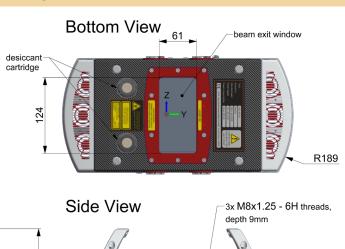
Typical applications include

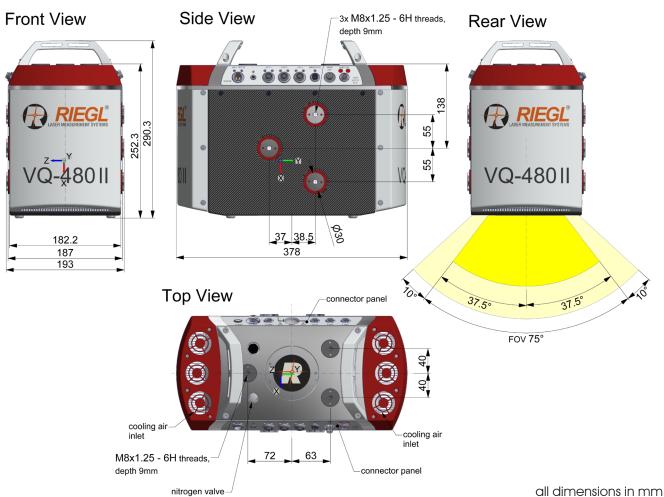
- Airborne Mapping using Manned or Unmanned Aircrafts
- Corridor Mapping
- City Modeling
- Agriculture & Forestry






Dimensional Drawings RIEGL VQ®-480 II

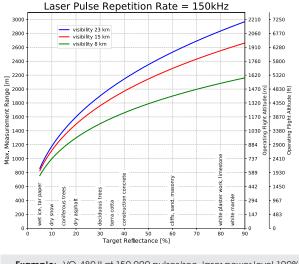


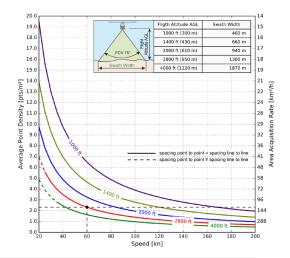


RIEGL VQ®-480 | Installation Example



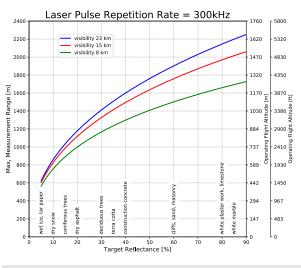
RIEGL VQ-480 II installed on GSM-4000 stabilized platform to be used in a helicopter or fixed-wing aircraft

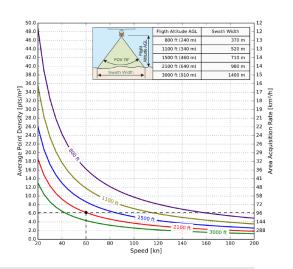




Example: VQ-480 II at 150,000 pulses/sec, laser power level 100% Altitude = 2,800 ft AGL, Speed 60 kn

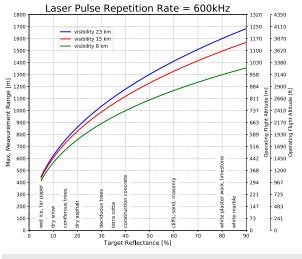
Results: Point Density ~ 2.32 pts/m²

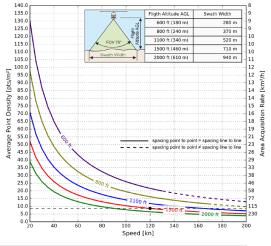




Example: VQ-480 II at 300,000 pulses/sec, laser power level 100% Altitude = 2,100 ft AGL, Speed 60 kn

Results: Point Density ~ 6.18 pts/m²





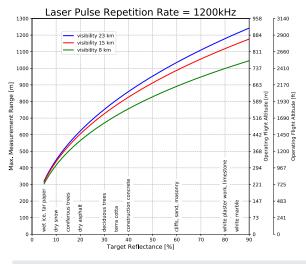
Example: VQ-480 II at 600,000 pulses/sec, laser power level 100% Altitude = 1,500 ft AGL, Speed 120 kn

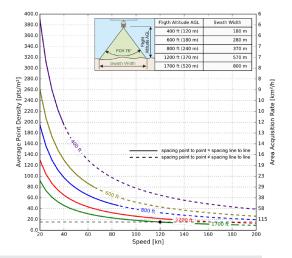
Results: Point Density ~ 8.66 pts/m²

The following conditions are assumed for the Operating Flight Altitude AGL

- ambiguity resolved by multiple-time-around (MTA) processing
- target size ≥ laser footprint
- average ambient brightness
- roll angle $\pm 5^{\circ}$
- \bullet operating flight altitude given at a FOV of +/- 37.5°

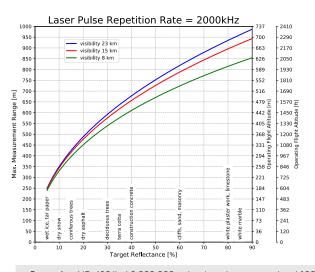
Maximum Measurement Range & Point Density RIEGL VQ®-480 II

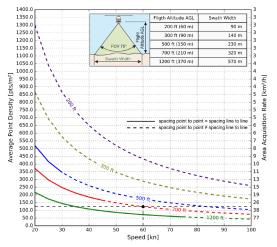




Example: VQ-480 II at 1,200,000 pulses/sec, laser power level 100% Altitude = 1,700 ft AGL, Speed 120 kn

Results: Point Density ~ 15.28 pts/m²





Example: VQ-480 II at 2,000,000 pulses/sec, laser power level 100% Altitude = 700 ft AGL, Speed 60 kn

Results: Point Density ~ 123.68 pts/m²

The following conditions are assumed for the Operating Flight Altitude AGL

- ambiguity resolved by multiple-time-around (MTA) processing
- $\bullet \ \text{target size} \geq \text{laser footprint} \\$
- average ambient brightness
- roll angle ±5°
- \bullet operating flight altitude given at a FOV of +/- 37.5°

Laser Product Classification

Safe for the naked eye (NOHD1) Safe for the aided eye (ENOHD2)

Class 3R Laser Product according to IEC 60825-1:2014

The following clause applies for instruments delivered into the United States: Complies with 21 CFR 1040.10 and 1040.11 except for conformance with IEC 60825-1 Ed.3., as described in Laser Notice No. 56, dated May 8, 2019.

 $> 0.5 \, \text{m}$

 $> 5 \, \mathrm{m}$



INVISIBLE LASER RADIATION AVOID DIRECT EYE EXPOSURE CLASS 3R LASER PRODUCT

PULSE DURATION APPROX. WAVELENGTH

1) Nominal Ocular Hazard Distance, based upon MPE according to IEC 60825-1:2014

2) Extended Nominal Ocular Hazard Distance, based upon MPE according to IEC 60825-1:2014

Range Measurement Performance

Measuring Principle

echo signal digitization, online waveform processing, time-of-flight measurement, multiple target capability

Laser Pulse Repetition Rate PRR 3)	150 kHz	300 kHz	600 kHz	1200 kHz	2000 kHz
Max. Measuring Range $^{4)5)}$ natural targets $\rho \geq 20$ % natural targets $\rho \geq 60$ %	1600 m 2500 m	1200 m 1900 m	850 m 1400 m	650 m 1050 m	500 m 800 m
Max. Operating Flight Altitude $^{4)6}$ (AGL) natural targets $\rho \geq 20$ %	1200 m 3950 ft	900 m 2950 ft	600 m 1950 ft	500 m 1650 ft	350 m 1150 ft
natural targets $\rho \geq 60 \%$	1850 m 6050 ft	1400 m 4600 ft	1050 m 3450 ft	800 m 2600 ft	600 m 1950 ft
Max. Number of Target per Pulse 7)	15	15	15	9	5

3) Rounded average PRR

4) Typical values for average conditions and average ambient brightness. In bright sunlight, the max. range is shorter than under an overcast sky.

The maximum range is specified for flat targets with size in excess of the laser beam diameter, perpendicular angle of incidence, and for atmospheric visibility of 23 km. Range ambiguities have to be resolved by multiple-time-around processing.

6) Typical values for max. effective FOV 75°, additional roll angle \pm 5° 7) If more than one target is hit, the total laser transmitter power is split and, accordingly, the achieveable range is reduced

Minimum Range 8) Accuracy 9) 11) Precision 10) 11)

Laser Pulse Repetition Rate 12) Max. Effective Measurement Rate

Echo Signal Intensity Laser Wavelength Laser Beam Divergence

20 m 20 mm 20 mm up to 2000 kHz

up to 1 250 000 meas./sec. (@ 2000 kHz PRR & 75° scan angle)

provided for each echo signal

near infrared ≤ 0.35 mrad 13)

8) Limitation for range measurement capability, does not consider laser safety issues!
9) Accuracy is the degree of conformity of a measured quantity to its actual (true) value.
10) Precision, also called reproducibility or repeatability, is the degree to which further measurements show the san

One sigma @ 150 m range under RIEGL test conditions.

User selectable.

Measured at 1/e² points, 0.35 mrad corresponds to an increase of 35 mm of beam diameter per 100 m distance.

Scanner Performance

Scanning Mechanism Scan Pattern Scan angle range Total Scan Rate Angular Step Width Δ 9 Angle Measurement Resolution

rotating polygon mirror parallel scan lines $\pm 37.5^{\circ} = 75^{\circ}$ 30 - 300 lines/sec. $0.002^{\circ} \leq \Delta \ \vartheta \leq 0.24^{\circ \ 14) \ 15)}$

0.001°

14) The angular step width depends on the selected laser PRR.

15) The maximum angular step width is limited by the maximum scan rate.

Data Interfaces

Configuration Scan Data Output Synchronization

Camera Interface

LAN 10/100/1000 MBit/sec LAN 10/100/1000 MBit/sec

Serial RS-232 interface, TTL input for 1 pps synchronization pulse, accepts different data formats for GNSS-time information 1 connector with power, RS-232, pps, trigger, exposure

2 connectors with power, 2x trigger, 2x exposure

Data Storage

Permanently Installed Data Storage Removable Data Storage

Solid State Disc SSD, 1 TByte

Cardholder for CFAST® 16) storage cards (up to 240 GByte)

16) CFast is a registered trademark of CompactFlash Association.

Technical Data RIEGL VQ®-480 II

General Technical Data

Power Supply Input Voltage Power Consumption Main Dimensions (L x W x H) Weight

without integrated IMU/GNSS with integrated IMU/GNSS

Humidity Protection Class Max. Flight Altitude

operating & not operating

Temperature Range

18 - 34 V DC

typ. 150 W, max. 250 W ¹⁾

378 mm x 193 mm x 252 mm (without mounted carrying handles)

10.1 kg 10.5 kg

non condensing

IP54, dust-proof and splash-proof

18500 ft (5600 m) above MSL (Mean Sea Level) -5° C up to $+40^{\circ}$ C (operation) / -10° C up to $+50^{\circ}$ C (storage)

Integrated IMU & GNSS (optional) 2)

IMU Accuracy Roll, Pitch Heading IMU Sampling Rate Position Accuracy (typ.) horizontal

vertical

 0.015° 0.035° 200 Hz

 $\leq 0.05 \, \text{m}$ \leq 0.1 m

Max. scan rate, all heaters in operation.
 Accuracy specifications for post-processed data.



RIEGL Laser Measurement Systems GmbH

Horn, Austria

Phone: +43 2982 4211 | www.riegl.com

RIEGL USA Inc.

Winter Garden, Florida, USA Phone: +1 407 248 9927 | www.rieglusa.com

RIEGL Japan Ltd. | www.riegl-japan.co.jp RIEGL China Ltd. | www.riegl.cn

RIEGL Australia Pty Ltd. | www.riegl.com RIEGL Canada Inc. | www.rieglcanada.com

RIEGL UK Ltd. | www.riegl.co.uk

